

# Operational use of remote sensing in Natural Resources Wales (NRW)

### **Dr Helena Sykes**

helena.sykes@naturalresourceswales.gov.uk



## Who are we?

### Formed April 1<sup>st</sup> 2013

- Countryside Council for Wales (CCW)
- Environment Agency Wales (EAW)
- Forestry Commission Wales (FCW)
- some functions of Welsh Government

### **April 2015**

- Internal Drainage Boards (IDBs)
- Largest Welsh Government sponsored body, ~1900 staff

Yn falch o arwain y ffordd at ddyfodol gwell i Gymru trwy reoli'r amgylchedd ac adnoddau naturiol yn gynaliadwy Proud to be leading the way to a better future for Wales by managing the environment and natural resources sustainably





### **Our roles and responsibilities**

- Adviser: principal adviser to Welsh Government, and adviser to industry and the wider public and voluntary sector, and communicator about issues relating to the environment and its natural resources
- Regulator: protecting people and the environment including marine, forest and waste industries, and prosecuting those who breach the regulations that we are responsible for
- Designator: for Sites of Special Scientific Interest areas of particular value for their wildlife or geology, Areas of Outstanding Natural Beauty (AONBs), and National Parks, as well as declaring National Nature Reserves
- Responder: to some 9,000 reported environmental incidents a year as a Category 1 emergency responder
- · Statutory consultee: to some 9,000 planning applications a year
- Manager/Operator: managing seven per cent of Wales' land area including woodlands, National Nature Reserves, water and flood defences, and operating our visitor centres, recreation facilities, hatcheries and a laboratory
- Partner, Educator and Enabler: key collaborator with the public, private and voluntary sectors, providing grant aid, and helping a wide range of people use the environment as a learning resource; acting as a catalyst for others' work
- Evidence gatherer: monitoring our environment, commissioning and undertaking research, developing our knowledge, and being a public records body
- Employer: of almost 1,900 staff, as well as supporting other employment through contract work

### Sustainable Management of Natural Resources (SMNR)

#### Cyfoeth Naturiol Cymru Natural Resources Wales

Introducing Sustainable Management of Natural Resources

www.naturalresources.wales

#### What are the principles?

| Principles of sustainable management of natural resources |                                 |  |  |  |
|---|---------------------------------|--|--|--|
| ۲   | Adaptive<br>management          | manage adaptively by planning, monitoring,<br>reviewing and where appropriate, changing<br>action  |  |  |
|   | Scale                           | consider the appropriate spatial scale for action  |  |  |
|   | Collaboration<br>and engagement | promote and engage in collaboration and cooperation  |  |  |
| 8   | Public Participation            | make appropriate arrangements for public participation in decision-making  |  |  |
|   | Evidence                        | take account of all relevant evidence, and gather evidence in respect of uncertainties   |  |  |
|   | Multiple benefits               | take account of the benefits and intrinsic value of natural resources and ecosystems   |  |  |
| •••   | Long term                       | take account of the short, medium and long term consequences of actions  |  |  |
|   | Preventative action             | take action to prevent significant damage to ecosystems  |  |  |
| ٧   | Building<br>resilience          | <ul> <li>take account of the resilience of ecosystems, in particular the following aspects:</li> <li>(i) diversity between and within ecosystems;</li> <li>(ii) the connections between and within ecosystems;</li> <li>(iii) the scale of ecosystems;</li> <li>(iv) the condition of ecosystems (including their structure and functioning);</li> <li>(v) the adaptability of ecosystems</li> </ul> |  |  |



# Wellbeing 🕨

A globally responsible Wales

A Wales of vibrant culture and thriving Welsh Language

The State of State of

A Wales of cohesive communities A prosperous Wales

> A resilient Wales

A healthier Wales

A more equal Wales

# Hyrwyddo'r **amgylchedd** Championing **the environment**

https://www.youtube.com/watch?v=RFIjJpo3QD8

### CORONAVIRUS

# STAY HOME PROTECT THE NHS SAVE LIVES

# Coronavirus (COVID-19)






lechyd Cyhoeddus Cymru Public Health Wales


#### What's classed as essential travel?

- To shop for **basic necessities**
- Exercise alone or with members of your household
- A medical need or to care for a vulnerable person
- Travelling to and from work when working from home is absolutely not possible
- Attending **social gatherings** with friends
- Meeting friends and family from other households
- Shopping unless it is for food





# Visit Wales. Later.



### **Satellites**

Aerial photography/ Lidar

Drones

ncreasing study area size

computational power needed Increasing data storage/

Increasing resolution



# Drones

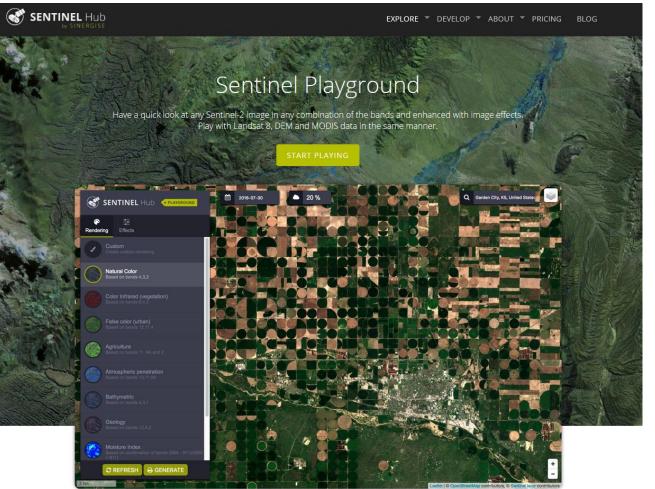
## **Waste Crime**





# **Sentinel Hub**

#### https://www.sentinel-hub.com/



https://www.sentinel-hub.com/explore/sentinel-playground https://www.sentinel-hub.com/explore/eobrowser/ Cyfoeth Naturiol Cymru Natural Resources Wales

## Sentinel Hub – paid account

https://www.sentinel-hub.com/pricing/

**Paid account:** 

- Direct feed into NRW GIS
- Access to commercial data Planet, Pleiades, SPOT

| Free<br><b>0€</b>  | Exploration<br>Non-Commercial / Research<br>25€<br>/ month<br>(billed 300€ annually)  | Basic<br>83.25€<br>/ month<br>(billed 999€ annually)  | Enterprise S<br>416.67€<br>/ month<br>(billed 5 000€ annually)              | Enterprise L<br>833.33€<br>/ month<br>(billed 10 000€ annually)                 |
|--|---|---|---|---|
| Download analytical data with EO<br>Browser<br>Community support<br>Non-commercial use     | All free features<br>+<br>OGC standard WMS / WCS / WMTS /<br>WFS<br>API for advanced features<br>Configuration Utility tool | All Exploration features<br>+<br>Commercial use   | All Basic features<br>+<br>Priority email support                           | All Basic features<br>+<br>Priority email support                               |
| Processing units<br>30 000 / month<br>300 / min<br>Requests<br>30 000 / month<br>300 / min | Processing units<br>30 000 / month<br>300 / min<br>Requests<br>100 000 / month<br>300 / min                                 | Processing units<br>70 000 / month<br>500 / min<br>Requests<br>700 000 / month<br>500 / min | Processing units<br>400 000 / month<br>1 000 / min<br>Requests<br>600 / min | Processing units<br>1 million / month<br>2 000 / min<br>Requests<br>1 200 / min |
| Creative Commons Attribution-<br>NonCommercial 4.0 International License                   | Creative Commons Attribution-<br>NonCommercial 4.0 International License<br>Free Trial                                      | Creative Commons Attribution 4.0<br>International License<br>Free Trial                     | Individual license<br>Free Trial  | Individual license<br>Free Trial  |

Cyfoeth Naturiol Cymru Natural Resources Wales

### Planet Scope

#### 155€


per package

Package contains a total of 100 km<sup>2</sup> of orders.

- Minimum area per order is 0.01 km<sup>2</sup>.
- Existing Planet users can use the data through Sentinel Hub using their own credentials.
- Any unordered package area expires 12 months after purchase.

#### Letters to persistent non-payers of road tax

THE BEHAVIOURAL INSIGHTS TEAM





"It is clear from earlier research studies that those being monitored generally do not know the extent of the monitoring capability"



Landowner / Contact Address Address Post Code Ein cyf/Our ref: Eich cyf/Your ref: Dyddiad/Date:

#### Dear Landowner / Contact,

(INSERT ACTIVITY ADDRESS)

Natural Resources Wales has detected a suspected waste deposit / burning of waste / land disturbance / movements of waste, at or near to this address:

Example - Insert Image Here



Anyone who imports, produces, carries, keeps, treats, disposes or has control of controlled waste' must be authorised to do so by Natural Resources Wales. Anyone failing to hold the proper authorisation connected with these activities could be prosecuted.

If you are engaging, or are allowing anyone else to engage in any waste activity without holding the appropriate authorisation you must stop. You can get advice on how to comply with your legal obligations from our website" or by phoning our customer contact centre on 0300 065 3000

Please note that Natural Resources Wales has the capability and technology to remotely monitor activities and changes to the environment, including waste activities. This can involve the use of statilite data, avail inagery and unmanned earlar value theice (UAV as commonly referred to as drones). Please be aware that where necessary we may instigate this monitoring without prior Natural Remoter Walkorform Natural Cymn.

Our Address Linel gwasnaethau ownreisid/Customer services line: 0300.085.3000 www.cyfoethnaturioicymru.gov.uk. / www.naturalresourceswates.gov.u Croesewir goheblaeth yn y Gymraeg a'r Saesneg Correspondence welcomed lu Welsh and English © Behavioural Insights Itd



You should also be aware that any illegal waste activity which results in an unauthorsied disposal of waste may also be subject to an "Unauthorsied Rate of Landfill Disposals Tax. This tax is collected and managed by the VHRA hereune Authority (VRA). Natura Resources Valles may share information with the VRA for the purpose of assisting the collection and management of te Lax. Further information with the VRA for the purpose of assisting the collection and management of the Lax. Further information on Landfill Disposals Tax. can be found on the VHRA website the Lax. Further and VHRA for the purpose of the VHRA website the Lax. Further and VHRA for the purpose of the VHRA website the Lax. Further and VHRA for the purpose of the VHRA website the Lax. Further and VHRA for the VHRA for the VHRA website the VHRA website the VHRA for the VHRA for the VHRA for the VHRA website the VHRA for the VHRA for the VHRA for the VHRA website the VHRA for the VHRA for the VHRA for the VHRA for the VHRA website the VHRA website the VHRA for the VHRA for the VHRA for the VHRA website the VHRA for the VHRA for the VHRA for the VHRA website the VHRA website the VHRA for the VHRA for the VHRA for the VHRA website the VHRA website the VHRA for the VHRA for the VHRA for the VHRA website the VHRA website the VHRA for the VHRA for the VHRA for the VHRA website the VHRA for the VHRA for the VHRA for the VHRA website the VHRA for the VHRA for the VHRA for the VHRA website the VHRA for the VHRA for the VHRA for the VHRA website the VHRA for the VHRA for the VHRA for the VHRA for the VHRA website the VHRA for the VHRA for the VHRA for the VHRA for the VHRA website the VHRA for the V

If you have any further questions please don't hesitate to contact me on Officer email Yours sincerely

Direct dial Direct e-mail XXXX@cyfoethnaturiolcymru.gov.uk

 See Schedule 1 to the <u>Controlled Waste (England and Wales) Regulations 2012</u> to check if your waste is controlled waste Minsulinaturalescources, wales/permits-and-cermissions/waste-permitting/7(angreen winauthorised disposals rates
 Minsulinotized disposals-and-lendfil-disposals-tax 

 Events Natural Resources Wales
 Search (e.g. permits, walking or rod licence)
 Q
 Check a permit or licence
 Cymraeg

 Flooding
 Permits and permitsions
 Evidence and data
 Guidance and advice
 Days out
 About us
 Report an incident

 Home > About us > News and events > News
 Socially distant but always on duty - using technology to catch waste criminals
 Vertice and advice
 Vertice and advice ad

Natural Resources Wales (NRW) is using high-tech surveillance techniques to tackle unscrupulous waste operators seeking to take advantage of the Coronavirus crisis.

#### 06 May 2020

Government guidelines on social distancing mean NRW officers are unable to use their usual investigation methods. As such, they have turned to sophisticated drone technology and satelite cameras to help in the tracking of waste criminals.

The new approach includes:

- Using drone footage to investigate illegal waste disposal.
- Participating and benefiting from research and tools created in partnership with the Scottish Environment Protection Agency through the Life SMART Waste Project.
- Trialling the use of satellite imagery obtained from the European Space Agency, as well as high resolution commercial satellite data.

Adrian Evans, head of NRW's Tackling Waste Crime initiative, explained:

"Social distancing is impacting on how companies supplying goods and services operate and waste criminals are taking advantage of this.

"We have had to modify our ways of working by developing technological solutions to support our work and ensure that waste operators comply with environmental regulations. Link



A Sec.

2. We're continuing to keep a close eye on river levels on the Wye at Monmouth, after the river reached recordbreaking levels earlier this morning.



💟 22 🔗 See Cyfoeth Naturiol Cymru | Natural Resources Wales's o...

Flooding – February 2020

Picture credit: https://www.itv.com/news/wales/2020-02-18/homes-evacuated-and-roads-closed-inmonmouth-as-severe-flood-warning-declared/

# Incidents



### COPERNICUS

Emergency Management Service

**Copernicus Emergency Management Service - Mapping** 

A service in support of European emergency response





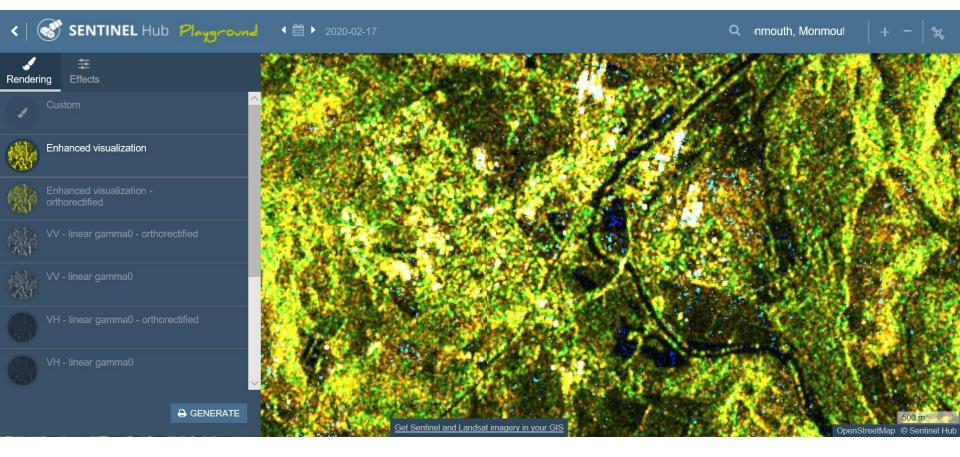




### International Charter: Space and Major Disasters Copernicus Emergency Management Service (EMS)

### **Flooding – Monmouth**

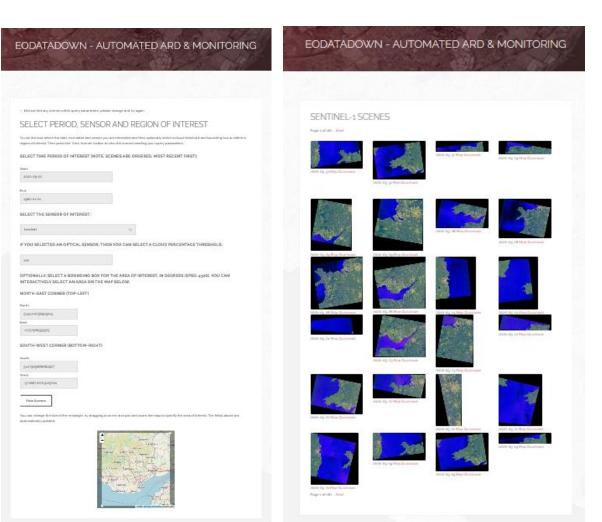




#### https://www.sentinel-hub.com/



### **Analysis Ready Data**



Sentinel 1 Sentinel 2 Landsat

Llywodraeth Cymru

Welsh Government

Processed to ARD standards

Cyfoeth

Naturiol Cymru

Natural

Wales

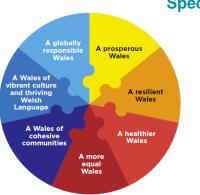
**Resources** 

The Remote Sensing and GIS Software Library (RSGISLib) https://www.rsgislib.org/





### Indicator 43 Well-being of Wales Extent of Semi-Natural Habitat



Agricultural data from Welsh Government

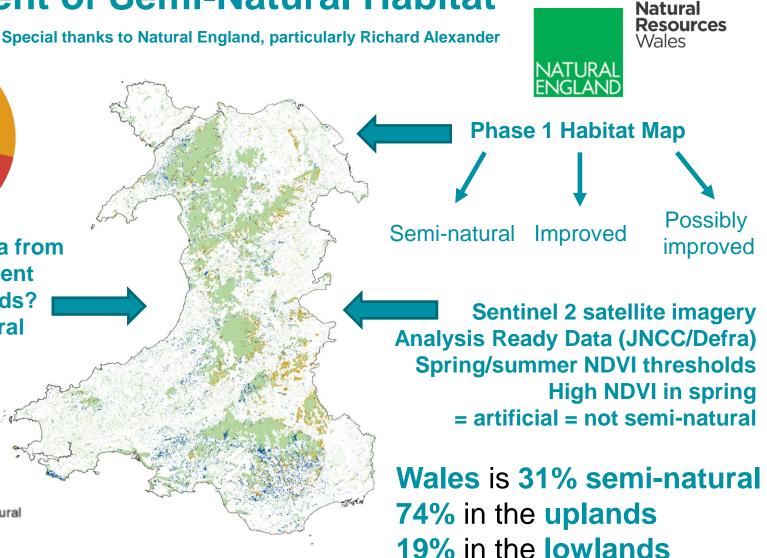
improved fields?not semi-natural

Elevation Slope Aspect Distance North

Candidate Semi-Natural

Bracken

Semi-Natural



Cyfoeth Naturiol

Cymru

# **National Lidar Coverage**



- New baseline dataset
- 1m resolution
- Leaf-off
- Planned to be flown next two winters
- All data open including point clouds

| Classification Code     | Parameters  |
|-------------------------|---|
| 1 – Default             | All points that do not fall within the parameters |
|                         | below   |
| 2 - Ground              | The algorithms best estimate as to which laser    |
|                         | returns are on the ground, based on various       |
|                         | parameters that determine if a point can be       |
|                         | described as ground i.e angle to its neighbours   |
| 3 – Low surface object  | 0.05 => Ground =< 0.15                            |
| 4 – Medium surface      | 0.15 => Ground =< 5                               |
| object                  |   |
| 5 – High surface object | 5 => Ground =< 100                                |
| 8 – Model keypoints     | Thinned version of the ground model with          |
|                         | reduced point density on flat surfaces and        |
|                         | retained point density in areas of relief change. |



Pulse classification according to Environment Agency schema Challenges

Resource

Costs

ICT

Legal

**Commercial data - terms and conditions** 

Who can I show data to?

Who can I share it with?

**Can I use the data in legal proceedings?** 

Sentinel Hub Documentation <u>Contact details</u> info@sentinel-hub.com <u>FAQs</u> <u>API documentation</u>

### **Drones – General Data Protection Regulation (GDPR)**



### Webinar – provisionally 15<sup>th</sup> Oct 5-Agencies ShARE



(Shared Agencies Regulatory Evidence programme)

Have a Safe Flight: drones and the law demystified



Register <u>here</u>

### Access NRW data

https://naturalresources.wales/evidence-anddata/access-our-data/

### **Access Geospatial data for Wales**

https://lle.gov.wales/home

### Procurement

https://www.sell2wales.gov.wales/

## **Contact us**

www.cyfoethnaturiol.cymru www.naturalresources.wales

enquiries@naturalresourceswales.gov.uk 0300 065 3000 (Mon-Fri, 9am-5pm)







